ROMAN SAUER

Pottery production at Velia: Ceramic raw materials and archaeometric analyses

1. Introduction

The local production of pottery, bricks and tiles has been assumed for Velia as well as for many other colonies in Magna Graecia at a rather early stage of research, but the characteristics and the development of this production remained unknown for a long time.¹ As the archaeological indicators for pottery production like kilns, spacers or misfired pieces are few, the studies of pottery from the Austrian team at Velia were complemented by archaeometric analyses, namely thin section and heavy mineral analyses, conducted by the present author.² The identification of the local production resulted mainly from the comparison of pottery with local clay resources, but also from the fact that coarse wares, bricks, and tiles displayed very similar element patterns and thus could be assumed to be local.

2. Ceramic raw materials

In the course of the FACEM-project numerous clay and raw materials from various production centres in Southern Italy have been collected and analyzed (fig.1). This present report, however, gives only an overview on the petrographic and mineralogical analyses and a characterisation of the locally or regional available raw materials of Velia.³ A small geological survey was undertaken into the surroundings of Velia in the 1990s (fig.2). Based

¹ Gassner et al. 2014. For the period of the 1970s see foremost Morel 1970; Morel 1974, 146-51; Morel 1999, 13-5.

² These analyses have been funded by two projects of the Austrian Science Fund FWF (P 10476-SPR from 1994-1997; P20597-G02 from 2008-2011). For the permission to sample various materials we are most grateful to the following *Soprintendenti* per Salerno, Benevento e Avellino, first of all to Giuliana Tocco Sciarelli, then Maria Luisa Nava and now to Adele Campanelli. For the archaeological publications see Gassner 2000a; Gassner 2000b; Trapichler 2000; Gassner 2003a; Gassner 2003b; Trapichler 2003b; Gassner 2006; Trapichler 2006; see also the preliminary reports Trapichler 2003a; Trapichler 2011; Gassner 2009; Gassner and Trapichler 2010; Gassner and Trapichler 2011; Gassner and Trapichler forthcoming. For the archaeometric analyses see the preliminary reports of Gassner and Sauer 2002; Gassner et al. 2003; Sauer 2003; in general see also Gassner 2009.

³ The topic has also recently been dealt with in Gassner et al. 2014.

on geological maps and literature, available at its time (1994),⁴ it was tried to obtain an overview on the locally available clay resources and to get reference samples of potential ceramic raw materials. More than 70 samples of locally available clays, silts and sands were taken from natural and artificial outcrops and have been analyzed (tab.1). It was also possible to retrieve samples from drill cores of several wells, drilled in the vicinity and within the excavation site, originally taken for paleo-climatologic and geomorphological research (fig.3).⁵ In this paper the emphasis is put on the provenance aspect to identify and characterise the local products. For better comparability, both the clay raw materials and the pottery have been analysed with the same petrographic methods (see *infra*).



Fig.1. Analyzed clay and raw materials from production centres in Southern Italy.

⁴ Based on Cocco 1971a; Cocco 1971b; Ortolani et al. 1991, 163-69, 4.

⁵ Ortolani 1999.

2.1. Overview of local ceramic raw materials

The locally available ceramic raw materials of Velia and their petrographical and mineralogical composition are a result of the regional geology of the hinterland and the Pleistocene to recent, local sedimentation history.

Within the area of the ancient town of Velia and its surroundings following geological formations occur (fig.2).⁶

- The oldest (basal) formation outcropping at Velia and its surroundings is the cretaceous Ascea Formation (Formazione di Ascea, Cenomanian to Neocomian age). Their flyschoid sediments consist of intercalated, fine grained, greyish to greenish siltstones, partially calcite cemented, fine grained sandstones and shale. Most of the hills and mountains on both sides of Velia belong to this formation.
- The Cretaceous succession of the Ascea Formation is unconformly overlain by the coarse grained sediments of the Centola Formation, probably of Pliocene age. The formation is characterised by sandy, very coarse grained conglomerates to boulder beds (e. g, the hill of the Castelluccio belongs to it).
- Pleistocene terrace deposits are developed for example in the South-Eastern part of the town (so-called Vignale) and along the northern flank of the Fiumarella valley. Other occurrences of such sediments are North of Velia along the Alento and Palistro valley (e.g. clay pit near Casal Velino, see fig.2 n. 14) Their sediments are composed of successions of sand, loam, shale with paleosol horizons. Important are also intercalations of partly strongly weathered, pyroclastics and tuffite horizons.
- The youngest sediments are Holocene to recent alluvial, colluvial and eluvial sediments, mainly gravel, sands and loams occurring in and along the flanks of the valleys of Alento, Fiumarella and Palistro. The most important local sources for ceramic raw materials are colluvial and Pleistocene terrace sediments, subordinate also reworked flysch sediments.

⁶ The nomenclature is based on Cocco 1971a; Cocco 1971b; Ortolani et al. 1991, 165; Sauer 1999.

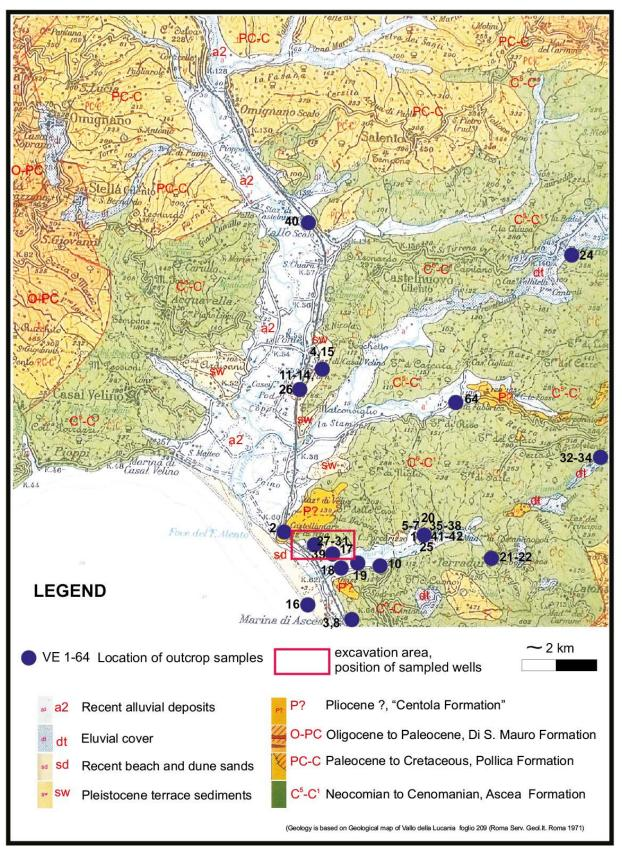


Fig.2. Location of relevant raw material samples at Velia and its surroundings shown on a simplified geological map (R. Sauer, based on Cocco 1971b). The numbers indicate findspots with the abbreviation VE in chapter.

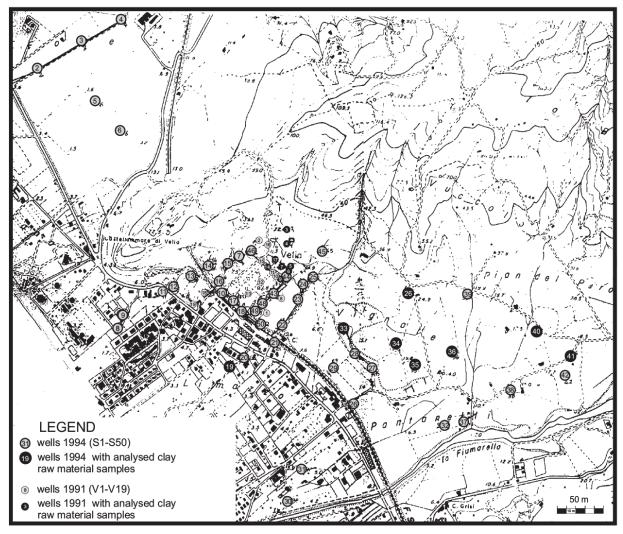


Fig.3. Location of drill cores at Velia.

2.2. Summarized petrographical and mineralogic characteristics of potential local Velinian ceramic raw materials

1. Pleistocene terrace deposits with silty clays within the area of Velia at the Vignale

(tab.1, fig.3, pl.1 – 2) Samples: S33/1; S34/2; S35/4; S35/3; S36/5

Matrix:

Fine grained to slightly micaceous. Partly fine grained iron oxide globulae (former pyrite) can be observed.

Natural temper grains:

Predominant mono- and polycrystalline quartz, subordinate potassium feldspars, (partly sericitised) and brownish iron oxide concretions, rare heavy minerals (mainly titan oxides, zircon), quartzite, sand/siltstone grains, muscovite, biotite/oxidised sheet silicates, traces of chert, altered volcanic rock fragments and sanidine.

Typical are flysch-shale and quartzite fragments and frequent iron oxide cemented aggregates. Some samples are slightly contaminated with altered tuffite particles. Chert and quartzite particles show partially iron oxide rimmed molds of dissolved carbonate rhombohedrons.

Heavy mineral composition:

Typical are the dominances of brookite/anatase and subordinate zircon, rare also titanite, tourmaline and rutile can be found. Only as traces clinopyroxenes, epidote/clinozoisite and hornblende occur.

Such clays have been used most likely for the production of common ware and of amphorae (see fabric types RVGK01-1b and RVA001a).

2. Paleosol horizons with altered pyroclastic layers intercalated in Pleistocene terrace deposits within the area of Velia (tab.1, fig.2-3, pl.3 - 4)

Samples: VE 39b; several wells S34/1; S34/1A; S35/1; S36/4; V4/2; V4/3; V5/3; V5/4; V5/5; V6/1; V6/2; V7/1

Matrix:

Extremely fine grained, practical devoid of mica. Consists probably mainly of smectite rich clay originating from decomposed volcanic ash.

Natural temper grains:

Predominant sanidine and partly strongly altered volcanic glass particles, subordinate quartz, volcanic rock fragments and brown iron oxide aggregates, rare biotite, sericitised feldspars, heavy minerals (mainly clinopyroxene, titan oxides, hornblende/amphibole) can be observed. Typical is the abundance of altered volcanic ash fragments. In one sample also abundant diatoms could be observed (S36/4).

Heavy mineral composition:

The mineral composition is dominated by brownish amphibole and clinopyroxene. Admixtures of such clays have been most likely observed in local common ware and amphorae fabrics (see fabric types RVGK01-1b and RVA001a).

3. Sandy loams from colluvial sediments in the area of Velia (e. g Vignale)

(tab.1, fig.2, pl.5 – 6) Samples: VE 27; VE 28; VE 29; VE 30; VE 31

Matrix:

The slightly micaceous matrix shows variable contents of fine mica.

Natural temper particles:

Predominant are brown iron oxide concretions, shale and siltstone fragments as well as mono and polycrystalline quartz. Subordinate potassium feldspars (partly sericitised), rare muscovite, plagioclase, rare heavy minerals, quartzite, muscovite, volcanic rock fragments can be found. Typical is the abundance of flysch fragments (shale, siltstone, quartzite clasts).

Heavy mineral composition:

The heavy mineral composition is dominated by brookite/anatase and subordinate clinopyroxene, rare zircon; Very rare also amphibole, rutile, titanite, tourmaline and garnet can be found. Such clays have been used mainly for mud bricks

4. Colluvium and Pleistocene terrace deposits with abundant reworked flysch clasts in the Northern part of the La Fiumarella valley (brick kiln) (tab.1, fig.2, pl.7 – 10)
Samples: VE/01; VE/05; VE/06; VE/09; VE/10; VE/22; VE/25; VE/35; VE/36; VE/37; VE/37; VE/38; VEL41/96; VEL42/96

Matrix:

Fine grained to slightly micaceous.

Natural temper grains:

Predominant mono and polycrystalline quartz and brownish iron oxide agglomerates, subordinate potassium feldspars (partly sericitised), rare muscovite, sand/siltstone grains, quartzite, crystalline rock fragments, heavy minerals (mainly clinopyroxenes, titan-oxides, hornblende/amphibole), traces of volcanic rock fragments and siliceous microfossils. Typical is the abundance of flysch to shale and quartzite fragments.

Heavy mineral composition:

The heavy minerals are dominated by brookite/anatase, and subordinate zircon, rare clinopyroxene, rare rutile, titanite, tourmaline, garnet, epidote/clinozoisite and amphibole can be found.

5. Various loam and silty clay deposits within Pleistocene terrace sediments and alluvial sediments from the Alento valley (e.g. clay pit) (tab.1, fig.2, pl.11 – 12) Samples: VE/11; VE/12; VE/13; VE/14; VE/26

Matrix:

The matrix shows variable mica contents and is very poorly sorted, natural temper is present.

Natural temper particles:

Mainly quartz and feldspar (mainly potassium feldspars, partly sericitised, very rare plagioclase, sanidine) and muscovite and brown iron oxide concretions, very rare heavy minerals (mainly clinopyroxene, titan oxides), quartzite, sand/siltstone grains, muscovite, chert and volcanic rock fragments. Typical is the increased mica content. Occasionally also decomposed carbonate concretions (most likely rhizolites) can be observed.

Heavy mineral composition:

Typical are dominances of brookite/anatase, clinopyroxene and zircon; accessory tourmaline, garnet, rutile and epidote/clinozoisite and hornblende/amphibole can be found.

6. Reworked and weathered clays in the area of the flysch zone "Formazione di Ascea" in the near surroundings of Velia (tab.1, fig.2 – 3, pl.13)

Samples: S26/2; VE/03; VE/04A; VE08; VE/15; VE/21; VE24; VE/32; VE/33; VE/34; VE/40/96; VEL/64

These raw materials show often a very heterogeneous composition and are very poorly sorted and often non plastic. Typical are the abundance of partly very coarse grained, heavily weathered and oxidised flysch components (weathered quartzitic sand and siltstones, fine grained shale clasts, etc. Sometimes also admixtures of paleosols with traces of volcanic material can be found. Few samples showed also poorly preserved carbonate aggregates (partly probably remains of rhizolites) and possible traces of gypsum.

Heavy mineral composition:

Typical are dominances of brookite/anatase and subordinate clinopyroxene and zircon; accessory hornblende/ amphibole, rutile, titanite, garnet and epidote/clinozoisite can be found.

This material seems to be only usable for the production of bricks/tiles.

2.3. Remarks to the use of local clays

Local common wares, but also kitchen ware and amphorae were manufactured in general from silty alluvial clays and paleosols (partially mixed with weathered volcanic tuffite horizons) derived mainly from the pleistocene terrace sediments. Occasionally, however, also reworked clays of the Ascea Formation were used.

Tiles, bricks and mud bricks were produced from all available Velinian raw materials, but sandy colluvial loams like those occurring in the Fiumarella valley near S. Maria were of particular importance (see fig.2). This fact is also emphasized by the localisation of a kiln for Hellenistic bricks in this area (see supra), but also mud bricks of the Archaic period were mainly made from colluvial sediments. Also the silty alluvial clays of the Alento valley were used until a few years ago by a modern brick plant near Casalvelino (fig.2, n. 11-14). Calcareous clays, especially suitable for the production of fine wares have not been found in the near surroundings of Velia so far.

The significant mineralogical-petrographical composition of the sediments occurring in the region of Velia easily allow to distinguish between pottery produced from local Velinian raw materials and imported wares of various other production sites (see fig.4 – 5). The main characteristic, common to all ceramic raw materials utilized at Velia, is the nearly complete absence of carbonate grains (with the exception of rare, heavily altered calcite vein and calcilutite fragments derived from the flysch zone). Typical is also the abundance of sericitised feldspars and a heavy mineral assemblage typically rich in brookite/anatase etc. (fig.4).

The region of Paestum, for example is distinguished by the abundance of carbonate grains in their temper grains due to the influence of a nearby carbonate source, see also further examples from southern Italy on fig.1 and fig.5.

3. Archaeometric analyses of pottery and raw materials

Following analyses have been performed:

Thin section analyses

From all samples petrographical thin sections have been prepared. Also clay and loam samples were analyzed by thin sections after having been fired to 750°C. As earlier studies of clays and tiles from Ischia⁷ have shown that most of these samples were artificially tempered with sand grains, we tried to analyze both separately, the natural temper of the clay/loam matrix and the possibly artificially added sand temper. Artificial tempering is often characterized by a significant hiatus in grain size between natural temper and the intentionally added, better sorted sand (bimodal grain size distribution). Based on observations of unfired, intentionally sand tempered ceramic, the grain size >200 μ has been selected for differentiation of artificial temper.

The poorly sorted particles of the grain size interval from 15μ to 200μ have been counted as natural temper. Of course this differentiation is only valid for obvious artificially tempered clays with a clear bimodal grain size distribution. In samples with no obvious intentional temper, e.g. no visible bimodal grain size distribution, like in natural raw materials, all particles >15 μ have been counted as natural temper.

⁷ These observations result from the analyses of tiles raw material and unfired bricks from the kilns under the church of S. Restituta, see Gassner and Sauer 2002, 553; see now also Olcese 2012, 345-48.

The thin-section analyses were mainly used to characterise the various fabrics by their typical texture (optical properties of matrix, amount of temper, grain size, sorting, pore types, etc.) and also to obtain some provenance information by analysing the mineralogical-petrographical composition of their inclusions (temper).

First by means of point counting analysis, partly also with standard comparison charts the proportion of matrix to temper was estimated (= volume percent). Grains > $\approx 15\mu$ were considered as "temper". For a standardised characterisation of the "temper" particles and to enable graphical presentation of the results, the following method, developed for semi quantitative estimation of the proportions of different temper grains occurring in the ceramic thin-sections, was used.

The relative grain proportions were classified as follows:

- a) occurrence within one (representative) field of view
- "dominant" (more than 20 grains): A (80)
- "very frequent" (10-19 grains): B (50)
- "frequent" (5-9 grains): C (30)
- "subordinate" (2-4 grains): D (15)

b) occurrence within 5 fields of view

- "moderate" (5-9 grains): E (10)
- "rare" (2-4 grains): F (5)
- c) The very rare constituents were classified as follows
- "very rare" (more than one occurrence per thin section) G (3)
- "traces" (one occurrence): H (1)

All samples were analyzed with the same magnification (200X). For graphical presentation the estimated verbal frequencies were then replaced by the numbers (given in parentheses). Graphical comparisons with results derived by conventional particle counting (e.g. 300 temper grains per thin-section) showed a very good practical comparability within the main constituents. But the now applied method however is significantly faster. Furthermore it showed also better results for the minor, but often more significant constituents, due to the

fact that one is forced to screen the entire thin-section. Grain size was estimated by measuring of 50 temper grains. Sorting and roundness was estimated by standard comparison charts.⁸

Heavy mineral analyses

In the case of sufficient sample material (>5g) it was possible to perform also heavy mineral analyses. Heavy mineral analyses⁹ provide provenance information and facilitate to differentiate between the imported wares and local products.¹⁰

For a quantitative analysis of the heavy mineral composition of pottery, the heavy minerals need to be concentrated.¹¹ To do this, the pottery samples have been first disaggregated with a mortar and pestle. Then the grain size fraction 0.125 – 0.04 mm has been gained by wet sieving. This fraction was then cleaned with diluted hydrochloric acid to remove iron oxide incrustations on the surface of the heavy minerals. Because apatite is soluble in hydrochloric acid, apatite normally was not counted. The cleaned grain fraction was then used for heavy mineral separation. The liquid used for separation was bromoform (with a density of 2.85). The obtained heavy mineral fractions were then mounted on glass slides with epoxy resin. The heavy minerals have been analyzed and counted by means of a polarising microscope. If possible always 200 translucent grains have been counted. The results of the heavy mineral analyses are presented in form of graphs and tables.

In general the heavy mineral analysis was very successful. Since some heavy minerals can be become altered during high firing temperatures, very high fired samples are not suitable or should be taken with caution for provenances studies, because some heavy minerals could be difficult to identify or are already missing (like e.g. garnets). The intentional addition of sand temper can influence the quantity and relative percentage of the heavy minerals. Several tests on locally available clays, sand and siltstones have been performed to be able to interpret this possible effect. During firing tests also the influence of firing temperature on heavy minerals has been studied. With the exception of some highly calcareous fine ware fabrics (partly not enough material was available) and overfired samples, the heavy mineral analyses showed good results.

⁸ e.g. in Orton et al. 1993, 239.

⁹ For a modern textbook on heavy minerals see also Mange and Maurer 1992, 147-55. For applications of heavy mineral analyses etc. see also Mange and Wright 2007, 1283-85.

¹⁰ Peacock 1967; see also Williams 1983.

¹¹ See also Sauer 1989 – 91.

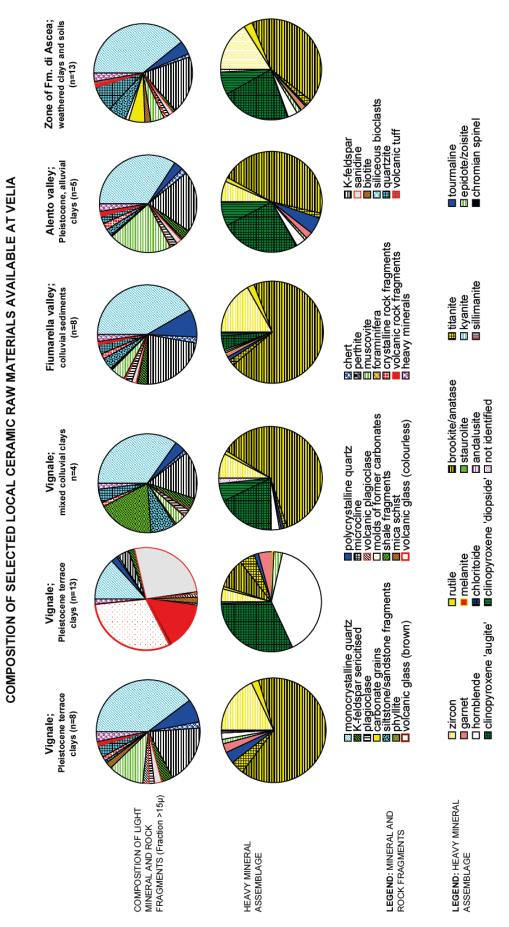


Fig.4. Local ceramic raw materials available at Velia.

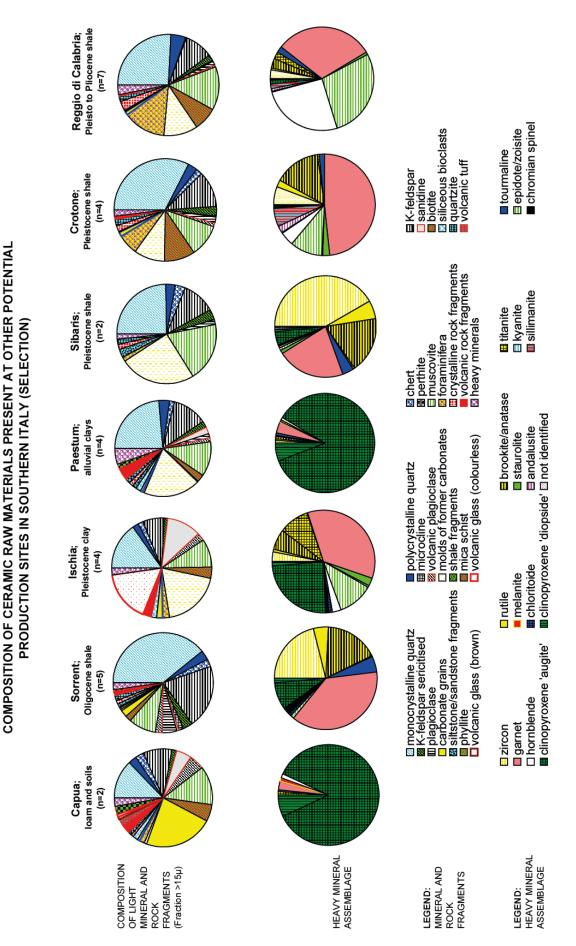


Fig.5. Ceramic raw materials present at other potential production sites in Southern Italy.

Sample number	Location of outcrop and drill core samples (depth in m below surface)	Field description	Sediment type
VE 01	Chapel S. Maria	weathered flysch clay or terrace loam, paleosol	Colluvium or terrace
VE 02	Castelluccio, Velia	loam from weathered conglomerate	Colluvium
VE 03	Marina di Ascea	weathered flysch clay, soil	weathered, reworked flysch sed.
VE 04a	Casal Velino Scalo	grey, reddish, brownish, fine clay, soil	weathered, reworked flysch sed.
VE 05	Road in the Fiumarella valley, near the torretta	sandy brown clay (loam)	Colluvium or terrace
VE 06	Outcrop near the torretta in the Fiumerella valley	clay river cond	Colluvium or terrace
VE 07	Fiumarella, brick kiln	river sand	Colluvium
VE 08 VE 09	Marina di Ascea Fiumarella valley	weathered flysch clay weathered flysch clay or terrace loam	Colluvium weathered, reworked flysch sed.
VE 09 VE 10	Fiumarella valley	weathered flysch clay of terrace loam, paleosol	Colluvium
VE 10	Clay pit of brick plant at Casalvelino	sandy clay, paleosol	Pleistocene terrace
VE 12	Clay pit of brick plant at Casalvelino	sandy clay	Pleistocene terrace
VE 13	Clay pit of brick plant at Casalvelino	sandy clay	Pleistocene terrace
VE 14	Clay pit of brick plant at Casalvelino	sandy clay	Pleistocene terrace
VE 15	Casal Velino Scalo	grey, reddish, brownish, fine clay, crumbly soil	weathered, reworked flysch sed.
VE 16	Beach near Marina di Ascea	recent beach sand, mixed with VE 14	sand
VE 17	Marina di Ascea, 400 m south of the ancient town	? sandy soil or weathering clay	Colluvium
VE 18	Fiumarella valley, 300 m southeast of tower C 9	river sand	sand
VE 19	Fiumarella valley	soil	Colluvium
VE 20	Fiumarella valley, 500m north of the chapel of S. Maria	weathered calcareous shale	weathered, reworked flysch sed.
VE 21	1,5 km northwest of Terradura	reddish brownish, flysch clay, weathering soil	weathered, reworked flysch sed.
VE 22	1,5 km northwest of Terradura	soil	weathered, reworked flysch sed.
VE 24	Pattano, north of Velia	soil or weathering loam	weathered, reworked flysch sed.
VE 25	Fiumarella valley, near ancient kiln brick	weathered flysch clay or terrace loam, paleosol	Colluvium or terrace
VE 26	Clay pit of brick plant at Casalvelino	silty shale, paleosol	Pleistocene terrace
VE 27	Velia, Vignale	soil or weathering loam, crumbly	Colluvium
VE 28	Velia, recent water well	soil or weathering loam, crumbly	weathered, reworked flysch sed.
VE 29	Velia, recent water well	soil or weathering loam, crumbly	weathered, reworked flysch sed.
VE 30	Velia, recent water well	soil or weathering loam, crumbly	weathered, reworked flysch sed.
VE 31	Velia, recent water well	soil or weathering loam, crumbly	weathered, reworked flysch sed.
VE 32	Fiumarella valley, road near St. Babara	weathered flysch clay	weathered, reworked flysch sed.
VE 33	Fiumarella valley, road near St. Babara	weathered flysch clay	weathered, reworked flysch sed.
VE 34	Fiumarella valley, road near St. Babara	weathered flysch clay	weathered, reworked flysch sed.
VE 35	Fiumarella valley, near ancient brick kiln	sandy clay	Colluvium or terrace
VE 36	Fiumarella valley, near ancient brick kiln	sandy clay	Colluvium or terrace
VE 37	Fiumarella valley, near ancient brick kiln	sandy clay	Colluvium or terrace
VE 38	Fiumarella valley, near ancient brick kiln	sandy clay	Colluvium or terrace
VE 39	Velia, Masseria Cobellis	coarse grained, sandy loam	Colluvium or terrace
VE 39b	Velia, Masseria Cobellis	sandy clay	Pleistocene terrace
VE 40/96 VE 41/96	Vallo Scalo Fiumarella valley, S. Maria	weathered flysch clay or terrace loam weathered flysch clay or terrace loam	weathered, reworked flysch sed.
	Fiumarella valley, S. Maria	weathered flysch clay of terrace loam	weathered, reworked flysch sed. Colluvium
VE 42/90 VEL64/97	Palistro valley near Petrosa	weathered flysch clay or terrace loam	weathered, reworked flysch sed.
Zeus	Velia, terrace of Zeus	fine to coarse grained sand	Colluvium
wells 1994		into to obtrico granted band	Condition
S19/4	-16.5 m	loamy sand	Colluvium
S26/1A	-1.4 m	loamy sand	Colluvium
S26/1B	-1.4 m	loamy sand, paleosol, altered tuffite	Pleistocene terrace
S26/2	-14 m	silty clay	reworked flysch sediments
S33/1	-11 m	silty clay with plant remains	Pleistocene terrace
S34/1	-4 m	paleosol, altered tuffite	Pleistocene terrace
S34/1A	-4.5 m	paleosol, altered tuffite	Pleistocene terrace
S34/2	-11 m	greyish-green, silty clay	Pleistocene terrace
S34/3	-14.9 m	loamy sand	Pleistocene terrace
S35/1	-3.7 m	paleosol, altered tuffite	Pleistocene terrace
S35/3	-10.3 m	silty clay	?Pleistocene terrace
S35/4	-11.3 m	silty clay	?Pleistocene terrace
S36/1	-4 m	weak loamy sand	Pleistocene terrace
S36/4	-8.2 m	black clay with plant remains, tuffitic	Pleistocene terrace
S36/5			Pleistocene terrace
S36/6	-9.4 m	silty, greyish-greenish clay	Distance i
	-12.7 m	loamy sand, reworked flysch	Pleistocene terrace
	-12.7 m -9.2 m	loamy sand, reworked flysch loam, reworked flysch, paleosol	Colluvium or terrace
S40/2	-12.7 m -9.2 m -17 m	loamy sand, reworked flysch loam, reworked flysch, paleosol clay, reworked flysch, paleosol	Colluvium or terrace Colluvium or terrace
S40/1 S40/2 S41/1	-12.7 m -9.2 m	loamy sand, reworked flysch loam, reworked flysch, paleosol	Colluvium or terrace
S40/2 S41/1 wells 1991	-12.7 m -9.2 m -17 m -1.3 m	loamy sand, reworked flysch loam, reworked flysch, paleosol clay, reworked flysch, paleosol colluvial clay	Colluvium or terrace Colluvium or terrace Colluvium
S40/2 S41/1 wells 1991 V 03/1	-12.7 m -9.2 m -17 m -1.3 m -3.6 m	loamy sand, reworked flysch loam, reworked flysch, paleosol clay, reworked flysch, paleosol colluvial clay greyish, loamy sand	Colluvium or terrace Colluvium or terrace Colluvium Pleistocene terrace
S40/2 S41/1 wells 1991 V 03/1 V 03/2	-12.7 m -9.2 m -17 m -1.3 m -3.6 m -7.8 m	loamy sand, reworked flysch loam, reworked flysch, paleosol clay, reworked flysch, paleosol colluvial clay greyish, loamy sand coarse grained sand	Colluvium or terrace Colluvium or terrace Colluvium Pleistocene terrace Pleistocene terrace
S40/2 S41/1 wells 1991 V 03/1 V 03/2 V 04/1	-12.7 m -9.2 m -17 m -1.3 m -3.6 m -7.8 m -1.9 m	loamy sand, reworked flysch loam, reworked flysch, paleosol clay, reworked flysch, paleosol colluvial clay greyish, loamy sand coarse grained sand aeolic sand, tuffitic influence or washed out	Colluvium or terrace Colluvium or terrace Colluvium Pleistocene terrace Pleistocene terrace Pleistocene terrace
S40/2 S41/1 wells 1991 V 03/1 V 03/2 V 04/1 V 04/2	-12.7 m -9.2 m -17 m -1.3 m -3.6 m -7.8 m -1.9 m -6.45 m	loamy sand, reworked flysch loam, reworked flysch, paleosol clay, reworked flysch, paleosol colluvial clay greyish, loamy sand coarse grained sand aeolic sand, tuffitic influence or washed out altered tuffite	Colluvium or terrace Colluvium or terrace Colluvium Pleistocene terrace Pleistocene terrace Pleistocene terrace Pleistocene terrace
S40/2 S41/1 wells 1991 V 03/1 V 03/2 V 04/1 V 04/2 V 04/3	-12.7 m -9.2 m -17 m -1.3 m -3.6 m -7.8 m -1.9 m -6.45 m -7 m	loamy sand, reworked flysch loam, reworked flysch, paleosol clay, reworked flysch, paleosol colluvial clay greyish, loamy sand coarse grained sand aeolic sand, tuffitic influence or washed out altered tuffite altered tuffite	Colluvium or terrace Colluvium or terrace Colluvium Pleistocene terrace Pleistocene terrace Pleistocene terrace Pleistocene terrace Pleistocene terrace
S40/2 S41/1 wells 1991 V 03/1 V 03/2 V 04/1 V 04/2 V 04/2 V 04/3 V 05/1	-12.7 m -9.2 m -17 m -1.3 m -3.6 m -7.8 m -1.9 m -6.45 m -7 m -1.2 m	loamy sand, reworked flysch loam, reworked flysch, paleosol clay, reworked flysch, paleosol colluvial clay greyish, loamy sand coarse grained sand aeolic sand, tuffitic influence or washed out altered tuffite aeolic sand, tuffitic influence or washed out	Colluvium or terrace Colluvium or terrace Colluvium Pleistocene terrace Pleistocene terrace Pleistocene terrace Pleistocene terrace Pleistocene terrace Pleistocene terrace
S40/2 S41/1 wells 1991 V 03/1 V 03/2 V 04/1 V 04/2 V 04/3 V 04/3 V 05/1 V 05/2	-12.7 m -9.2 m -17 m -1.3 m -3.6 m -7.8 m -7.8 m -1.9 m -6.45 m -7 m -1.2 m -3.4 m	loamy sand, reworked flysch loam, reworked flysch, paleosol clay, reworked flysch, paleosol colluvial clay greyish, loamy sand coarse grained sand aeolic sand, tuffitic influence or washed out altered tuffite aeolic sand, tuffitic influence or washed out coarse, loamy sand	Colluvium or terrace Colluvium or terrace Colluvium Pleistocene terrace Pleistocene terrace Pleistocene terrace Pleistocene terrace Pleistocene terrace Pleistocene terrace Pleistocene terrace
S40/2 S41/1 wells 1991 V 03/1 V 03/2 V 04/1 V 04/2 V 04/3 V 04/3 V 05/1 V 05/2 V 05/3	-12.7 m -9.2 m -17 m -1.3 m -3.6 m -7.8 m -1.9 m -6.45 m -7 m -1.2 m -3.4 m -3.8 m	loamy sand, reworked flysch loam, reworked flysch, paleosol clay, reworked flysch, paleosol colluvial clay greyish, loamy sand coarse grained sand aeolic sand, tuffitic influence or washed out altered tuffite altered tuffite aeolic sand, tuffitic influence or washed out coarse, loamy sand paleosol, altered tuffite	Colluvium or terrace Colluvium or terrace Colluvium Pleistocene terrace Pleistocene terrace Pleistocene terrace Pleistocene terrace Pleistocene terrace Pleistocene terrace Pleistocene terrace Pleistocene terrace
S40/2 S41/1 wells 1991 V 03/1 V 03/2 V 04/1 V 04/2 V 04/3 V 05/1 V 05/1 V 05/2 V 05/3 V 05/4	-12.7 m -9.2 m -17 m -1.3 m -3.6 m -7.8 m -1.9 m -6.45 m -7 m -1.2 m -3.4 m -3.8 m -5 m	loamy sand, reworked flysch loam, reworked flysch, paleosol clay, reworked flysch, paleosol colluvial clay greyish, loamy sand coarse grained sand aeolic sand, tuffitic influence or washed out altered tuffite altered tuffite actic sand, tuffitic influence or washed out coarse, loamy sand paleosol, altered tuffite paleosol, altered tuffite	Colluvium or terrace Colluvium or terrace Colluvium Pleistocene terrace Pleistocene terrace Pleistocene terrace Pleistocene terrace Pleistocene terrace Pleistocene terrace Pleistocene terrace Pleistocene terrace Pleistocene terrace Pleistocene terrace
S40/2 S41/1 wells 1991 V 03/1 V 03/2 V 04/1 V 04/2 V 04/3 V 05/1 V 05/1 V 05/2 V 05/3 V 05/4 V 05/5	-12.7 m -9.2 m -17 m -1.3 m -3.6 m -7.8 m -1.9 m -6.45 m -7 m -1.2 m -3.4 m -3.8 m -5 m -5.3 m	loamy sand, reworked flysch loam, reworked flysch, paleosol clay, reworked flysch, paleosol colluvial clay greyish, loamy sand coarse grained sand aeolic sand, tuffitic influence or washed out altered tuffite altered tuffite aeolic sand, tuffitic influence or washed out coarse, loamy sand paleosol, altered tuffite paleosol, altered tuffite altered tuffite	Colluvium or terrace Colluvium or terrace Colluvium Pleistocene terrace Pleistocene terrace
S40/2 S41/1 wells 1991 V 03/1 V 03/2 V 04/1 V 04/2 V 04/3 V 05/1 V 05/2 V 05/3 V 05/4 V 05/5 V 06/1	-12.7 m -9.2 m -17 m -1.3 m -3.6 m -7.8 m -1.9 m -6.45 m -7 m -1.2 m -3.4 m -3.8 m -5 m -5.3 m -2.4 m	loamy sand, reworked flysch loam, reworked flysch, paleosol clay, reworked flysch, paleosol colluvial clay greyish, loamy sand coarse grained sand aeolic sand, tuffitic influence or washed out altered tuffite aeolic sand, tuffitic influence or washed out coarse, loamy sand paleosol, altered tuffite paleosol, altered tuffite paleosol, altered tuffite	Colluvium or terrace Colluvium or terrace Colluvium Pleistocene terrace Pleistocene terrace
S40/2 S41/1 wells 1991 V 03/1 V 03/2 V 04/1 V 04/2 V 04/3 V 05/1 V 05/2 V 05/3 V 05/4 V 05/5 V 06/1 V 06/2	-12.7 m -9.2 m -17 m -1.3 m -3.6 m -7.8 m -7.8 m -1.9 m -6.45 m -7 m -1.2 m -3.4 m -3.8 m -5 m -5.3 m -2.4 m -4.3 m	loamy sand, reworked flysch loam, reworked flysch, paleosol clay, reworked flysch, paleosol colluvial clay greyish, loamy sand coarse grained sand aeolic sand, tufftic influence or washed out altered tuffite altered tuffite aeolic sand, tufftic influence or washed out coarse, loamy sand paleosol, altered tuffite altered tuffite altered tuffite altered tuffite altered tuffite altered tuffite altered tuffite altered tuffite altered tuffite	Colluvium or terrace Colluvium or terrace Colluvium Pleistocene terrace Pleistocene terrace
S40/2 S41/1 wells 1991 V 03/1 V 03/1 V 04/1 V 04/2 V 04/1 V 04/2 V 04/2 V 05/1 V 05/2 V 05/3 V 05/4 V 05/5 V 05/5 V 05/5 V 06/2 V 06/2 V 06/2	-12.7 m 92 m -17 m -1.3 m -3.6 m -7.8 m -1.9 m -6.45 m -7 m -1.2 m -3.4 m -3.4 m -3.8 m -5 m -5 m -5.3 m -2.4 m -4.3 m -2.6 m	loamy sand, reworked flysch loam, reworked flysch, paleosol clay, reworked flysch, paleosol colluvial clay greyish, loamy sand coarse grained sand aeolic sand, tuffitic influence or washed out altered tuffite altered tuffite aeolic sand, tuffitic influence or washed out coarse, loamy sand paleosol, altered tuffite paleosol, altered tuffite altered tuffite altered tuffite altered tuffite altered tuffite altered tuffite altered tuffite altered tuffite altered tuffite altered tuffite	Colluvium or terrace Colluvium or terrace Colluvium Pleistocene terrace Pleistocene terrace
S40/2 S41/1 wells 1991 V 03/1 V 03/2 V 04/1 V 04/2 V 04/2 V 04/3 V 05/1 V 05/2 V 05/2 V 05/4 V 05/5 V 05/4 V 05/5 V 05/1 V 06/2 V 06/1 V 06/2 V 06/1 V 06/2 V 07/1 V 07/2	-12.7 m -9.2 m -17 m -1.3 m -3.6 m -7.8 m -1.9 m -6.45 m -7 m -1.2 m -3.4 m -3.8 m -5 m -5.3 m -2.4 m -4.3 m -2.6 m -5 m	loamy sand, reworked flysch loam, reworked flysch, paleosol clay, reworked flysch, paleosol colluvial clay greyish, loamy sand coarse grained sand aeolic sand, tuffitic influence or washed out altered tuffite altered tuffite active altered tuffite paleosol, altered tuffite paleosol, altered tuffite altered tuffite	Colluvium or terrace Colluvium or terrace Colluvium Pleistocene terrace Pleistocene terrace
S40/2 S41/1 wells 1991 V 03/1 V 03/2 V 04/1 V 04/2 V 04/3 V 05/1 V 05/2 V 05/3 V 05/5 V 05/5 V 06/1 V 06/2 V 07/1 V 07/2 V 07/3	-12.7 m -9.2 m -17 m -1.3 m -3.6 m -7.8 m -1.9 m -6.45 m -7 m -1.2 m -3.4 m -3.8 m -5.3 m -2.4 m -2.6 m -5 m -6.6 m	loamy sand, reworked flysch loam, reworked flysch, paleosol clay, reworked flysch, paleosol colluvial clay greyish, loamy sand coarse grained sand aeolic sand, tuffitic influence or washed out altered tuffite altered tuffite aeolic sand, tuffitic influence or washed out coarse, loamy sand paleosol, altered tuffite altered tuffite altered tuffite altered tuffite altered tuffite altered tuffite altered tuffite altered tuffite altered tuffite altered tuffite loamy sand coarse grained sand	Colluvium or terrace Colluvium or terrace Colluvium Pleistocene terrace Pleistocene terrace
S40/2 S41/1 wells 1991 V 03/1 V 03/2 V 04/1 V 04/2 V 04/2 V 04/2 V 05/2 V 05/1 V 05/2 V 05/3 V 05/4 V 05/5 V 05/4 V 05/5 V 05/1 V 05/2 V 05/1 V 05/2 V 05/1 V 05/2 V 05/1 V 05/2 V 05/2 V 05/1 V 05/2 V 05/2 V 05/1 V 05/2 V 05/1 V 05/2 V 05/1 V 05/2 V 05/2 V 05/1 V 05/2 V 07/2 V 07/4 V 07/2 V 07/4	-12.7 m -9.2 m -17 m -1.3 m -3.6 m -7.8 m -1.9 m -6.45 m -7 m -1.2 m -3.4 m -3.8 m -5 m -5.3 m -2.4 m 4.3 m -2.6 m -5 m -5 m -5 m -7.8 m	loamy sand, reworked flysch loam, reworked flysch, paleosol clay, reworked flysch, paleosol colluvial clay greyish, loamy sand coarse grained sand aeolic sand, tuffitic influence or washed out altered tuffite aeolic sand, tuffitic influence or washed out coarse, loamy sand paleosol, altered tuffite paleosol, altered tuffite altered tuffite altered tuffite altered tuffite altered tuffite altered tuffite altered tuffite coarse grained sand coarse grained sand	Colluvium or terrace Colluvium or terrace Colluvium Pleistocene terrace Pleistocene terrace
S40/2 S41/1 wells 1991 V 03/1 V 03/2 V 04/1 V 04/2 V 04/3 V 05/1 V 05/2 V 05/3 V 05/4 V 05/5 V 05/4 V 05/5 V 05/1 V 05/2 V 05/2 V 05/1 V 05/2 V 07/1 V 07/3	-12.7 m -9.2 m -17 m -1.3 m -3.6 m -7.8 m -1.9 m -6.45 m -7 m -1.2 m -3.4 m -3.8 m -5.3 m -2.4 m -2.6 m -5 m -6.6 m	loamy sand, reworked flysch loam, reworked flysch, paleosol clay, reworked flysch, paleosol colluvial clay greyish, loamy sand coarse grained sand aeolic sand, tuffitic influence or washed out altered tuffite altered tuffite aeolic sand, tuffitic influence or washed out coarse, loamy sand paleosol, altered tuffite altered tuffite altered tuffite altered tuffite altered tuffite altered tuffite altered tuffite altered tuffite altered tuffite altered tuffite loamy sand coarse grained sand	Colluvium or terrace Colluvium or terrace Colluvium Pleistocene terrace Pleistocene terrace

Tab.1. Characteristics of local Velinian raw materials.

References

Cocco, E. 1971a. Carta Geologica d'Italia, Foglio 209: Vallo della Lucania. Rome: Servizio Geologico d'Italia.

- -. 1971b. Note illustrative della Carta Geologica d'Italia. Foglio 209: Vallo della Lucania. Rome: Ist.Poligrafico e Zecca dello Stato - Archivi di Stato.
- Gassner, V. 2000a. "Überlegungen zur Entstehung von Amphorentypen im östlichen und westlichen Mittelmeerraum." In Die Ägäis und das westliche Mittelmeer. Beziehungen und Wechselwirkungen 8.-5. Jh.
 v. Chr. Akten des Symposions Wien 24.-27. März 1999, edited by F. Krinzinger, 493-96. Archäologische Forschungen Band 4. Wien: Verl. der Österr. Akad. der Wiss.
- -. 2000b. "Produktionsstätten westmediterraner Amphoren im 6. und 5. Jh. v. Chr." Laverna 11: 106-37.
- -. 2003a. Materielle Kultur und kulturelle Identität in Elea in spätarchaisch-frühklassischer Zeit. Untersuchungen zur Gefäss- und Baukeramik aus der Unterstadt (Grabungen 1987-1993). Velia Studien 2. Wien: Verl. der Österr. Akad. der Wiss.
- -. 2003b. "Economia e commercio ad Elea in età tardo-arcaica." In *Elea Velia, le nuove ricerche, Atti del Convegno di studi 14 dicembre 2001*, edited by G. Greco, 91-100. Quaderni del Centro Studi Magna Grecia I. Pozzuoli: Naus.
- -. 2006. "Elea/Velia, Terrasse I: Die spätarchaische Wohnbebauung und das sogenannte Heiligtum des Poseidon Asphaleios." ÖJh 74: 39-71.
- -. 2009. "Pottery production at Elea/Velia in the 6th and 5th c. BC." In *Les productions céramiques du Pont-Euxin* à l'époque grecque (Bucarest, 18-23 septembre 2004), edited by P. Dupont and V. Lungu, 67-77. Il mar nero VI. Roma: Edizioni Quasar di Severino Tognon ; Paris: Maison des sciences de l'homme.
- Gassner, V., and R. Sauer. 2002. "Archaeometrical characterisation and provenance studies on pottery found at Velia (Southern Italy)" In Archaeometry 98: Proceedings of the 31st International Symposion, Budapest, April 26 May 3, 1998, edited by E. Jerem and K.T. Biro, 547-54. BARIntSer. 1043 (II). Oxford: Archaeopress.
- Gassner, V., and M. Trapichler. 2010. "La ceramica di Velia nel IV e III sec. a. C." In *Grecs et indigènes de la Catalogne à la Mer Noire. Actes des rencontres du programme européen Ramses 2, 2006 2008*, edited by H. Tréziny, 159-70. Bibliothèque d'archéologie méditerranéenne et africaine 3, Paris: Errance; Aix-en-Provence: Centre Camille-Jullian.
- -. 2011. "Fabrics of Velia." FACEM. http://facem.at/img/pdf/Fabrics_of_Velia_05_06_2011.pdf.
- Forthcoming. "La ceramica a vernice nera da Velia nel V sec. a. C. la produzione locale e le sue relazioni con le officine di Poseidonia." In *Fingere ex argilla. Le produzioni ceramiche a vernice nera del golfo di Salerno, Atto del Convegno*, edited by A. Serritella. Salerno: Università degli Studi di Salerno.

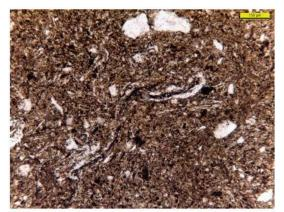
- Gassner, V., G. Greco, and R. Sauer. 2003 "Analisi archeometriche a Velia: ceramiche arcaiche e laterizi" In *Elea-Velia. Le nuove ricerche. Atti del Convegno di Studi, Napoli, 14 dicembre 2001*, edited by G. Greco, 199-205. Pozzuoli: Naus.
- Gassner, V., M. Trapichler, and R. Sauer. 2014. "Pottery Production at Velia: Archaeometric Analyses and the Typological Development of Glazed Ware, Coarse Wares and Transport Amphorae." In Archeometry. Comparing experiences, edited by G. Greco and L. Cicala, 191-269. Quaderni del Centro Studi Magna Grecia 19. Pozzuoli: Naus.
- Mange, M.A., and H.F.W. Maurer. 1992. Heavy Minerals in Colour. London: Chapman and Hall.
- Mange, M.A., and D.T. Wright. 2007. *Heavy Minerals in Use*. Developments in Sedimentology 58. Amsterdam: Elsevier.
- Morel, J.-P. 1970, "Sondages sur l'acropole de Vélia." PP 25: 131-45.
- -. 1974. "La céramique archaïque de Vélia et quelques problèmes connexes." In Simposio internacional de Colonizaciones, Barcelona 1971, edited by E. Ripoll Perelló and E. Sanmartí Greco, 148-57. Barcelona: Diputación Provincial, Instituto de Prehistoria y Arqueología.
- –. 1999. "Hyélè revue à la lumière de Massalia." In Neue Forschungen in Velia. Akten des Kongresses "La ricerca archeologica a Velia" (Rom, 1.-2. Juli 1993). Veranstaltet vom Historischen Institut beim Österreichischen Kulturinstitut in Rom und von der Soprintendenza archeologica per le province di Salerno, Avellino e Benevento, edited by F. Krinzinger and G. Tocco, 11-22. Velia Studien 1. Wien: Verl. der Österr. Akad. der Wiss.
- Olcese, G. 2012. Atlante dei siti di produzione ceramica (Toscana, Lazio, Campania e Sicilia) con le tabelle dei principali relitti del Mediterraneo occidentale con carichi dall'Italia centro meridionale. IV secola a.C. I secolo d.C. Immensa Aequora 2. Rome: Quasar.
- Ortolani, F. 1999. "Evoluzione geologica dell'area archeologica di Velia (Cilento, Italia meridionale) in relazione alle variazioni climatiche avvenute nel periodo storic nel bacino mediterraneo." In Neue Forschungen in Velia. Akten des Kongresses "La ricerca archeologica a Velia" (Rom, 1.-2. Juli 1993). Veranstaltet vom Historischen Institut beim Österreichischen Kulturinstitut in Rom und von der Soprintendenza archeologica per le province di Salerno, Avellino e Benevento, edited by F. Krinzinger and G. Tocco, 125-38. Velia Studien 1. Wien: Verl. der Österr. Akad. der Wiss.
- Ortolani, F., S. Pagliuca, and R.M. Toccaceli. 1991. Osservazioni sull'evoluzione geomorfologica olocenica della piana costeria ci Velia (Cilento, Campania) sulla base di nuovi rinvenimenti archeologici, Geogr. Fis. inam.Quat. 14: 163-69.

Orton, C., P. Tyers, and A. Vince. 1993. Pottery in Archaeology. Cambridge: Cambridge University Press.


Peacock, D.P.S. 1967. "The heavy mineral analysis of pottery: a preliminary report." Archaeometry 10: 97-100.

- Sauer, R. 1989 91. "Die Anwendung der Schwermineralanalyse für die Herkunftsbestimmung von antiker Keramik anhand von Beispielen aus Carnuntum und St. Pölten." *Wiener Berichte über Naturwissenschaften in der Kunst 6/7*: 121-41.
- -. "Sedimente und Sedimentationsgeschichte in der Unterstadt von Velia." In Neue Forschungen in Velia.
 Akten des Kongresses "La ricerca archeologica a Velia", Rom, 1.-2. Juli 1993, edited by F. Krinzinger and G.
 Tocco, 117-24. Velia Studien I, Archäologische Forschungen 2. Wien: Verlag der Österreichischen Akademie der Wissenschaften.
- –. 2003. "Archäometrische Analysemethoden." In Materielle Kultur und kulturelle Identität in Elea in spätarchaisch-frühklassischer Zeit. Untersuchungen zur Gefäss- und Baukeramik aus der Unterstadt (Grabungen 1987-1993), edtied by V. Gassner, 34-6. Velia Studien 2. Wien: Verl. der Österr. Akad. der Wiss.
- Trapichler, M. 2000. "Glanztonware Klassischer und Hellenistischer Zeit aus der Unterstadt von Velia." Master thesis, Vienna University.
- -. 2003a. "Glanztonware klassischer Zeit aus der Unterstadt von Elea Form und Produktion." In Akten des 9. Österreichischen Archäologentages am Institut für Klassische Archäologie der Paris Lodron-Universität Salzburg vom 6. - 8. Dezember 2001, edited by B. Asamer and W. Wohlmayer, 215-20. Wien: Phoibos-Verl.
- -. 2003b. "Ceramica a vernice nera di età classica da Elea: produzione locale ed importazioni" In *Elea-Velia. Le nuove ricerche. Atti del Convegno di Studi, Napoli, 14 dicembre 2001*, edited by G. Greco, 207-16. Pozzuoli: Naus.
- –. "Kontinuität und Veränderung. Studien zur Keramik spätklassischer und hellenistischer Zeit aus Velia."
 Ph.D.diss., Vienna University.
- -. 2011. "Glanztonware aus Velia vom letzten Drittel des 4. bis zur Mitte des 3.Jhs. v. Chr." In *Proceedings of the* 7th International Meeting on Hellenistic Pottery, Aigion, 4 9th April 2005, edited by M. Kazakou, 603-12.
 Athen: Print Antonis E. Bouloukos & Co.
- Williams, F. 1983. "Petrology of ceramics." In *The petrology of archaeological artefacts*, edited by D.R.C. Kempe and A.P. Harvey, 301-7. Oxford: Clarendon Press.


This article should be cited as: Sauer, R. 2015. "Pottery production at Velia: Ceramic raw materials and archaeometric analyses." In FACEM (version 06/06/2015) (http://www.facem.at/project-papers.php).



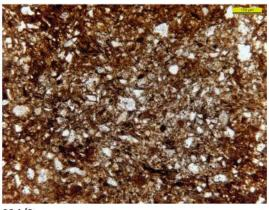
S33/1 pleistocene terrace deposit core sample silty/sandy clay with plant remains thin section overview; //pol




S33/1 pleistocene terrace deposit core sample silty/sandy clay with plant remains thin section overview; #pol



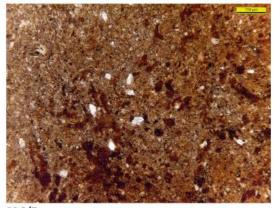
S34/2 pleistocene terrace deposit core sample silty clay thin section overview; #pol



S34/2 pleistocene terrace deposit core sample silty clay thin section overview; //pol




S36/5 pleistocene terrace deposit core sample silty clay thin section overview; #pol




S36/5 pleistocene terrace deposit core sample silty clay thin section overview; //pol




S33/1 pleistocene terrace deposit core sample k-feldspar grain #pol




S33/1 pleistocene terrace deposit core sample polycrystalline quartz grain #pol




S35/3 pleistocene terrace deposit core sample monocrystalline quartz grain #pol



S35/3 pleistocene terrace deposit core sample feldspar grains #pol




S33/1 pleistocene terrace deposit core sample crystalline rock fragment #pol




S34/2 pleistocene terrace deposit core sample muscovite flake #pol




S34/1 pleistocene terrace core sample sanidine grains //pol



S34/1 pleistocene terrace core sample sanidine thin section overview; #pol




S35/1 pleistocene terrace core sample altered pyroclastic layer thin section overview; //pol



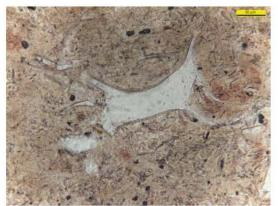
S35/1 pleistocene terrace core sample sandy clay, altered pyroclastic layer thin section overview; #pol



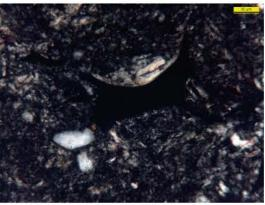
V04/3 pleistocene terrace core sample sandy clay mixed with altered pyroclastic layer thin section overview; #pol




V05/5 pleistocene terrace core sample sandy clay mixed with altered pyroclastic layer thin section overview; #pol



V04/3 pleistocene terrace core sample volcanic glass fragments, shards //pol



V04/3 pleistocene terrace core sample partly altered volcanic glass fragments, shards #pol



S36/4 pleistocene terrace core sample sanidine #pol



V04/2 pleistocene terrace core sample volcanic feldspar and sericitised k-feldspar #pol




S35/1 pleistocene terrace core sample volcanic rock fragment thin section overviewe; //pol




S34/1A pleistocene terrace core sample biotite flake //pol




VE27 Colluvium Velia, Vignale sandy loam thin section overview; #pol




VE27 Colluvium Velia, Vignale sandy loam thin section overview; #pol




VE28 Colluvium Velia, Vignale sandy loam, quartzitic and flysch shale fragments thin section overview; #pol



VE29 Colluvium Velia, Vignale layered siltstone fragment thin section overview; //pol



VE29 Colluvium Velia, Vignale sandy loam thin section overview; #pol




VE29 Colluvium Velia, Vignale


thin section overview; //pol




VE27 Colluvium Velia, Vignale clay clasts (flysch material) //pol




VE30 Colluvium Velia, Vignale quartzite with sericite #pol




VE30 Colluvium Velia, Vignale plagioclase #pol



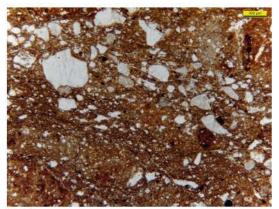
VE30 Colluvium Velia, Vignale perthite #pol




VE27 Colluvium Velia, Vignale sericitised plagioclase #pol




VE30 Colluvium Velia, Vignale quartz cemented siltstone #pol




VE01 Colluvium Chapel S. Maria sandy loam thin section overview; //pol




Colluvium road in the Fiumarella valley near the Toretta sandy loam thin section overview; #pol




VE10 Colluvium Fiumarella valley weathered flysch clay/terrace loam paleosol thin section overview; #pol



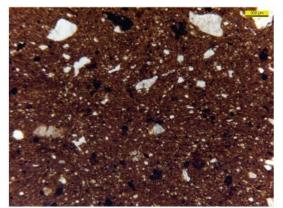
VE10 Colluvium 1.5 km north west of Terradura soil/ weathered flysch thin section overview; #pol



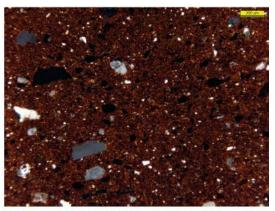
VE25 Colluvium Fiumarella valley near ancient kiln soil/weathered flysch clay thin section overview; #pol



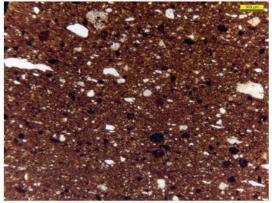
VE38 700°C Colluvium Fiumarella valley near ancient brick kiln sandy clay thin section overview; #pol




VE37 700°C Colluvium Fiumarella valley near ancient brick kiln sandy clay thin section overview; //pol



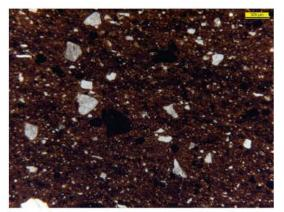
VE37 700°C Colluvium Fiumarella valley near ancient brick kiln sandy clay thin section overview; #pol



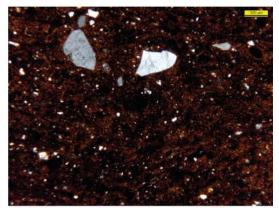
VE37 800°C Colluvium Fiumarella valley near ancient brick kiln sandy clay thin section overview; //pol



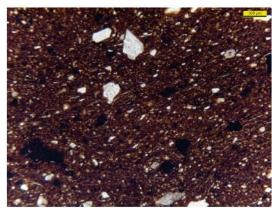
VE37 800°C Colluvium Fiumarella valley near ancient brick kiln sandy clay thin section overview; #pol



VE37 900°C Colluvium Fiumarella valley near ancient brick kiln sandy clay thin section overview; //pol




VE37 900°C Colluvium Fiumarella valley near ancient brick kiln sandy clay thin section overview; #pol



VE37 1000°C Colluvium Fiumarella valley near ancient brick kiln sandy clay thin section overview; //pol



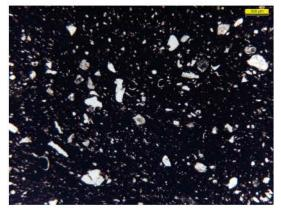
VE37 1000°C Colluvium Fiumarella valley near ancient brick kiln sandy clay thin section overview; #pol



VE37 1100°C Colluvium Fiumarella valley near ancient brick kiln sandy clay thin section overview; //pol



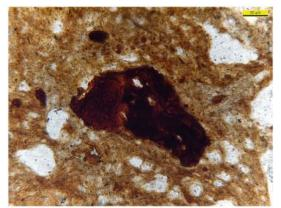
VE37 1100°C Colluvium Fiumarella valley near ancient brick kiln sandy clay thin section overview; #pol



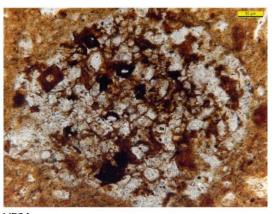
VE37 1200°C Colluvium Fiumarella valley near ancient brick kiln sandy clay thin section overview; //pol




VE37 1200°C Colluvium Fiumarella valley near ancient brick kiln sandy clay thin section overview; #pol




VE01 Colluvium Fiumarella valley near ancient brick kiln iron oxide //pol



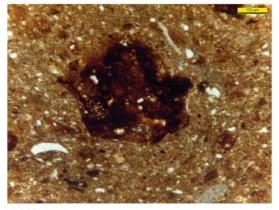
VE01 Colluvium Fiumarella valley near ancient brick kiln iron oxide cemented sandstone grain //pol




VE05 Colluvium road in the Fiumarella valley near the toretta plagioclase and mica #pol



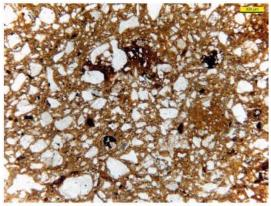
VE01 Colluvium Fiumarella valley near ancient brick kiln polycrystalline quartz #pol




VE25 Colluvium Fiumarella valley near ancient kiln iron oxide cemented agglomerate //pol



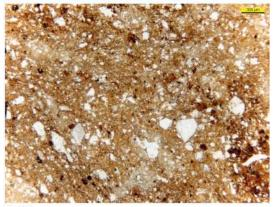
VE05 Colluvium road in the Fiumarella valley near the toretta K-feldspar #pol




VE11 pleistocene clay pit of brick plant at Casalvelino sandy clay thin section overview; //pol



VE11 pleistocene clay pit of brick plant at Casalvelino sandy clay thin section overview; #pol




VE12 pleistocene clay pit of brick plant at Casalvelino sandy clay thin section overview; //pol




pleistocene clay pit of brick plant at Casalvelino sandy clay thin section overview; #pol




VE26 pleistocene clay pit of brick plant at Casalvelino silty shale thin section overview; //pol




VE12 pleistocene clay pit of brick plant at Casalvelino silty shale thin section overview; #pol



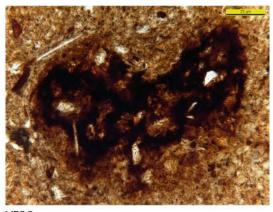
VE12 pleistocene clay pit of brick plant at Casalvelino volcanic rock fragment #pol



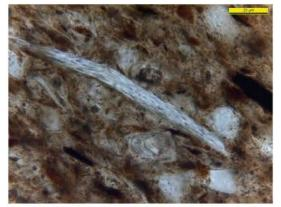
VE12 pleistocene clay pit of brick plant at Casalvelino volcanic rock fragment #pol




VE13 pleistocene clay pit of brick plant at Casalvelino carbonate concretion, rhizolite //pol



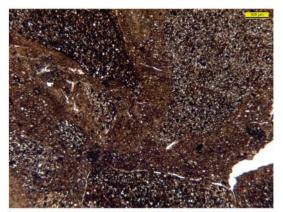
VE26 pleistocene clay pit of brick plant at Casalvelino iron oxide cemented agglomerate //pol




VE26 pleistocene clay pit of brick plant at Casalvelino muscovite flake //pol



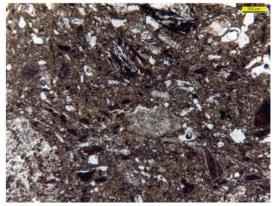
VE26 pleistocene clay pit of brick plant at Casalvelino muscovite flake #pol




S26/2 Formazione di Ascea core sample silty clay thin section overview; //pol



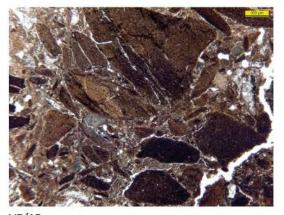
S26/2 Formazione di Ascea core sample silty clay thin section overview; #pol




VE/03 Formazione di Ascea Marina di Ascea weathered flysch clay, soil thin section overview; //pol



VE/03 Formazione di Ascea Marina di Ascea weathered flysch clay, soil thin section overview; #pol



VE/15 Formazione di Ascea Marina di Ascea weathered flysch clay, soil thin section overview; //pol



VE/24 Formazione di Ascea Marina di Ascea weathered flysch clay, soil thin section overview; #pol